

AGENDA



PROCESS TO DATE



WHAT WE HEARD FROM YOU



YOUR BIG
IDEAS
TRANSLATED
INTO A PROPOSED
PLAN
[COLLABORATIVE
PLANNING]



WHAT'S NEXT?



QUESTIONS



Neighborhood Study Footprint





STAGE 1 Understand The Neighborhood

The first 3 months of the planning process will focus on understanding the people and geography of the neighborhood. The planning team will gather information on both the past and present of the community through surveys, interviews, observations and creative conversations.





STAGE 2 Create a Shared Vision

After understanding the neighborhood, the planning team will work with the community to create a shared vision for the future of the neighborhood. Creative conversations with residents, businesses, community leaders and other stakeholders will define goals and priorities.



STAGE 3 Design a Plan

Once a shared vision is in place, the planning team will create detailed plans for the neighborhood including people, buildings, services, infrastructure and public space. Alternatives and a draft plan will be presented to the residents and broader community for input before the plan is finalized.









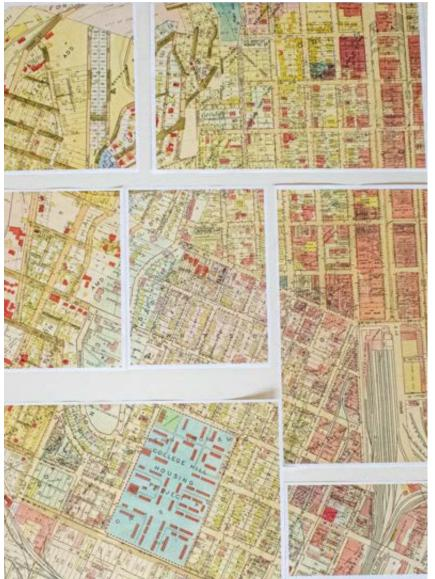
Month 9

STAGE 4 Make an Action Plan

In the final stage the planning team will create a common document with actionable next steps to inform the path forward for the future of the neighborhood. The final plan will guide the implementation of immediate and long term projects.



History

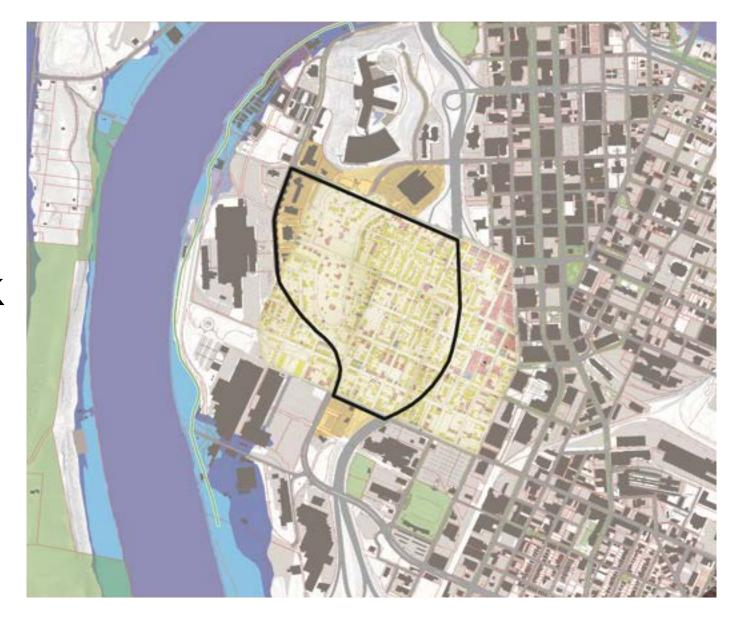




Understanding the PAST



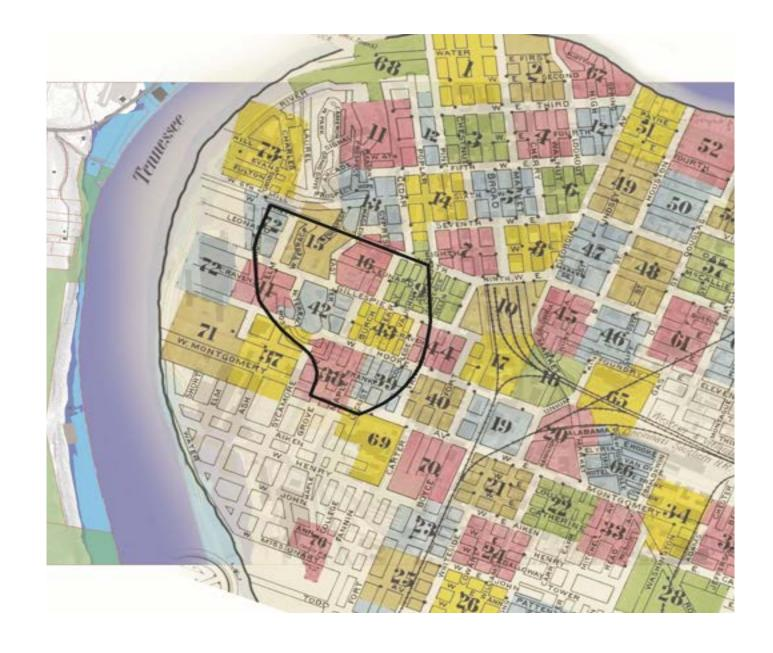
Historic Street Network 1919






Historic Blocks 1901













My Neighborhood's Past, Present & Future...



Historic Photo Collection from Residents









College Hill Courts, early 1940s - photos contributed by resident Joy Johnson.

Historic Narrative: Westside Research









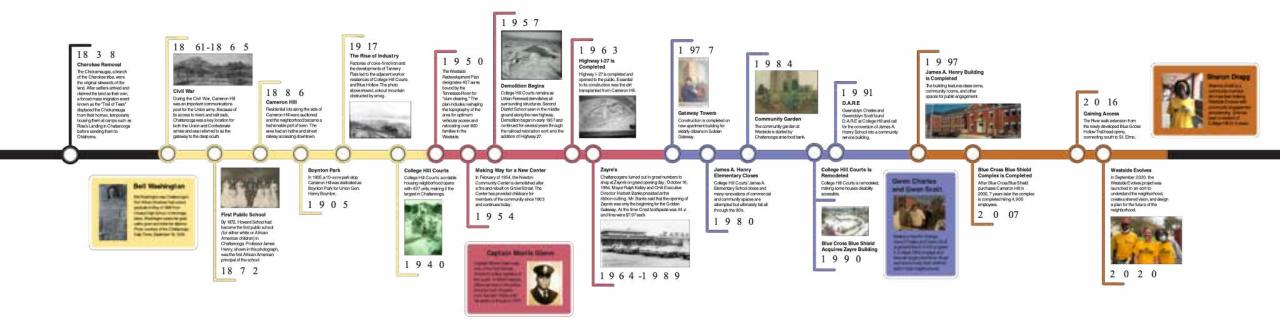






Articles and photographs compiled from local resources to inform historic narrative and a timeline.

HISTORY OF THE WESTSIDE



STE WARDS OF THE LAND

IN DU STRIAL NEIGHBORHO OD

U.B.BAN BENEWAL

G OL DEN GATE WAY

O AT E WAY





Local author and historian Rita Hubbard engaged to lead historic narrative (author <u>African Americans of Chattanooga</u>)

1,000 Resident Bags & Workshop Folders Distributed









Engagement at the College Hill Flagpole





Capturing the Everyday Life of the PRESENT

Photograph by artist Andrew Travis





The Imagination Team









Artist in Residence: Charlie Newton









Charlie's artistic interpretation of the planning process from Community Advisory Group meetings.

Oral History Collecting at James A Henry 'Memory Room'







Rodney Brown

Sharon Dragg

Dorothea Sorrell



Digital Storytelling: Ben Banks





Documenting the everyday life of residents and key community landmarks on neighborhood walks.



Looking Towards the Future

A special place to be preserved – James A Henry Building






A Community Landmark to be Preserved – Grace Tree

Bare arms saluting in all directions. Offering hugs to those down below Cypress () Maple Poplar Rooted in a space that shares voices. Loud and clear we hear the ancestors. Protection lives under her branches. Times move but she is constant. Making a way to handle the struggl A balancing act unlike no other. A place. A face. Solitude. A community giving Grace. Erika Roberts



A Community Landmark to be Preserved – THE FLAGPOLE







Artist Andrew Travis

Resident Artist Terrance McCrobey (14 yo)



Interpretations of a historic community landmark, the central flagpole in College Hill Courts.

A Community Landmark to be Preserved— Shelia Jennings Park






Special Places to be Preserved— Renaissance Church + Newton Center





Uplifting history – A Neighborhood Life Book













Celebrate the Westside: Community-Inspired Art & Poetry for Kwanzaa





Bricks are strong.

Bricks have legacy.

Bricks are loyal.

These bricks represent unity.

Arrows pointing.

Arrows informing.

These arrows lead.

Hands that touch

Hands that guide

Link hands and unite.

Building up the community with the spirit of sharing resources.

People grow.

Businesses grow.

Community grows.

Rich and rooted.

The branches of Grace

giving shade and perfect shadows.

Respecting the purpose and trusting the process

Gather close and enjoy the harvest

We've come far but not the farthest

The ancestors got us here; let's be clear

In the spirit of Sankofa..we go back and get it.

Today we create with our legacy in mind

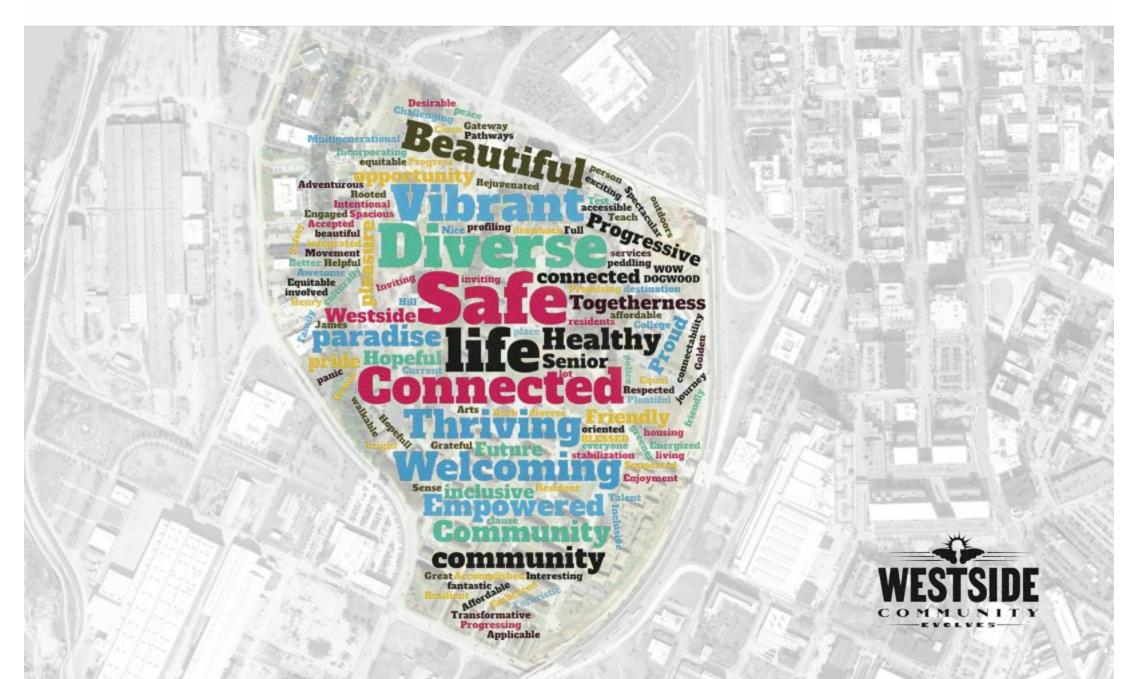
Entering a new chapter we believe

Entering a new time we pay attention

Entering a new year we will achieve.

~Erika Roberts

PROVIDE A WORD OR PHRASE THAT REFLECTS HOW YOU ENVISION THE NEIGHBORHOOD IN THE FUTURE:





Feedback from Recent Workshops

March 2021 Workshops



Exercises + Work Sessions

Online Polling: Housing Design, Streetscape and Open Space Preferences; People/Supportive Services Priorities; Vision for a Future Westside

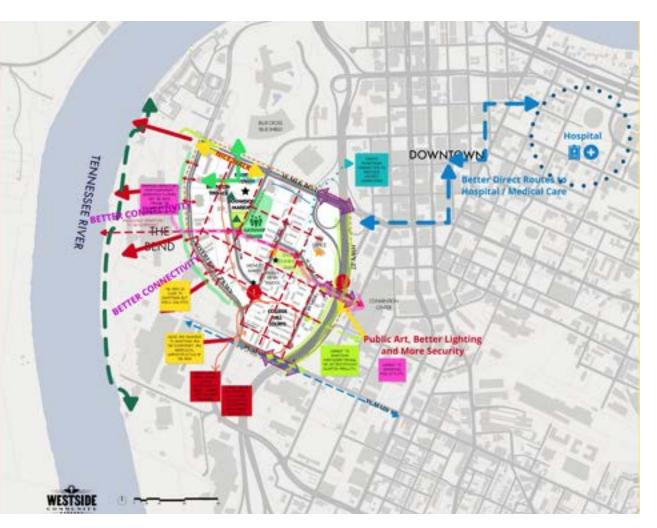
Design Workshop: The built environment

Services Workshop: Education & Youth; Health & Wellness; Income & Employment

Pre-Workshop/Other Activities: Resident and Community Survey; Imagination Team Exercises; Stakeholder Interviews; Residential and Commercial Market Assessments



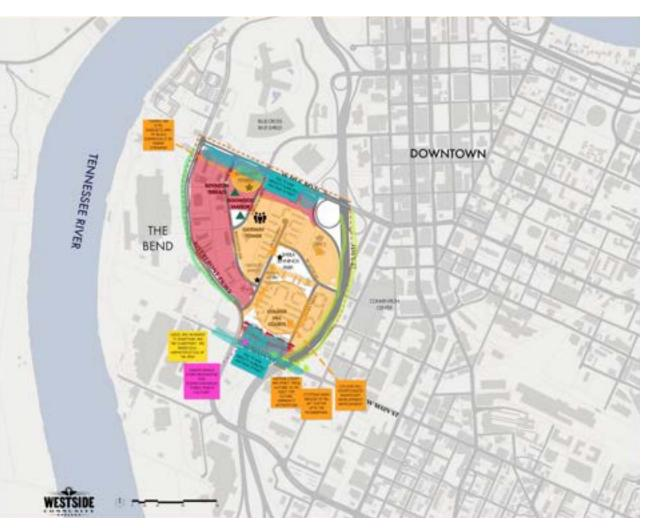
Community Feedback on Connectivity





- Connect to downtown, convention center
- Better + more reliable bus connections to jobs and amenities
- Connections to river
- Better internet connectivity: unreliable and unaffordable; Digital divide is widening the inequality
- More pedestrian friendly: walkable and rideable (walkers, bikers and wheelchairs)
- Downtown Shuttle service (and stops)
- Need more covered stops
- Topo challenge: how to get back up hill from lower area (ex. store)
- Main Street is GOOD, easy in and out access
- Library is a primary destination
- Lack of parking
- Unclear access through site "jacked up"
- GPS directions don't get people correctly through the community. Hard to navigate.
- Need benches along MLK to allow for places of rest on their way downtown
- No buses to North Shore
- Need more and wider sidewalks and good crossings; ramps
- Stitch with The Bend
- Better street grid neighborhood is impenetrable and isolated
- Enhance tunnels
- 12th Street is unsafe
- If fire, wheelchairs can't get down stairs (Gateway Residents)
- YMCA route is important
- Too Far to go to get to Food Stamps

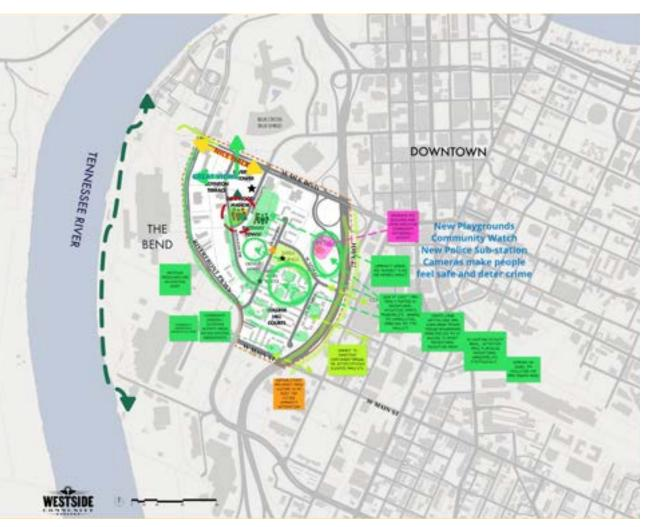
Community Feedback on Housing





- Shopping and mixed-use best centered in the middle of the community for all to access
- Highrise near James A Henry
- Townhomes along Main Street
- Diversify housing; not just high-rises (Dogwood residents)
- In towers, need opportunities to encourage more communication among residents
- Single story residences for elderly and disabled
- Commercial along Main Street
- BCBS was an old shopping center would be a good location
- Possibly flip YFD and housing locations
- Up to 5 stories
- Updated housing conveniences
- Space between housing (not stacked on top of each other)
- Yards and porches
- Big windows for views (Gateway residents)

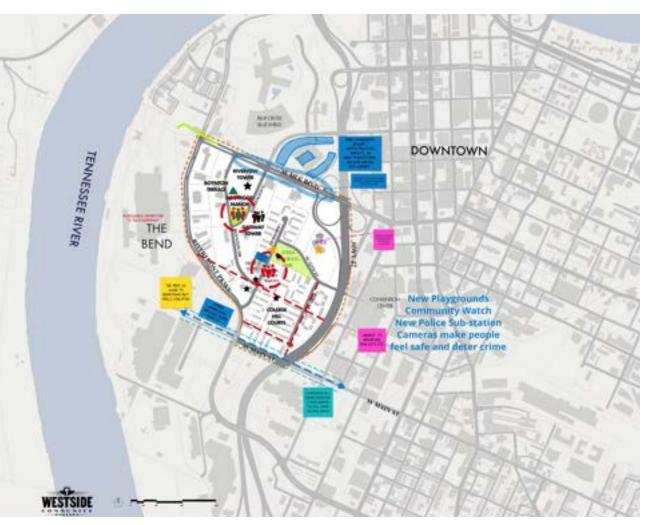
Community Feedback on Open Space





- Community Garden for health and fitness
- Shuttle for seniors to activities
- YFD centrally located for senior and youth activities, fitness, exercise programs, etc.
- Boynton Hill area has a sense of calm
- Gazebos at Boynton are good
- Need more landscaping and outdoor seating
- Need more designated non-smoking areas
- Picnic areas with grills
- Sports courts
- Better playground
- Flower gardens outside their homes (they use to compete with their neighbors for awards/recognition)
- Dog Park (residents have dogs)
- Multi-generational places of interaction between top and bottom of hill
- Built-in surfaces (ex. shuffleboard, checkerboard, etc)
- Water features
- Flowers
- Lots of talent in the community, outdoor stage area?

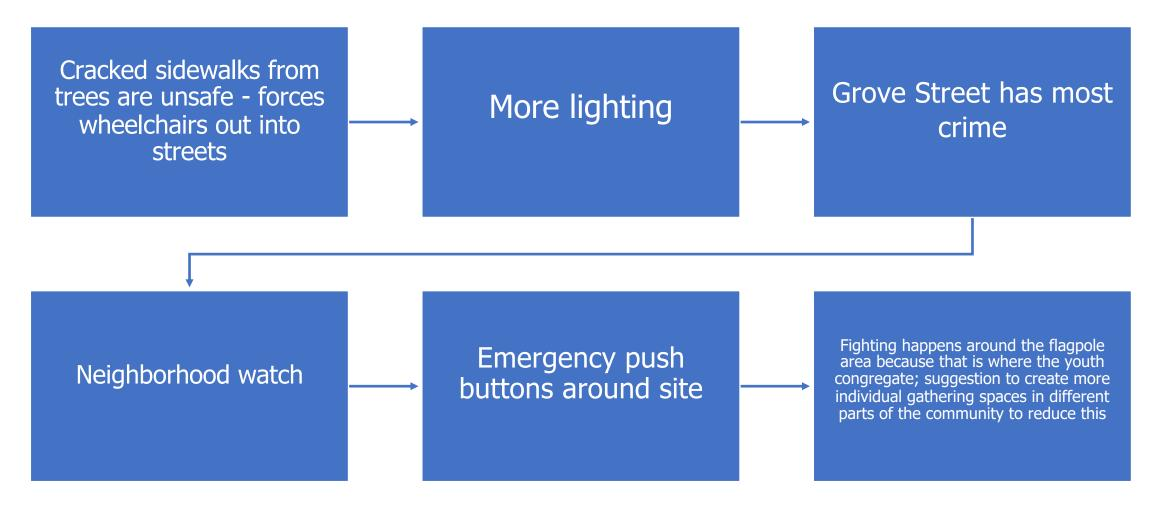
Community Feedback on Amenities



WESTSIDE

- Grocery store along MLK
- Drug Store
- Blue Cross used to be a Zair/Red Food Store (similar to a Walmart)
- Urgent Care
- Bingo Hall
- Senior Daycare and Clubhouse
- Computer Lab
- Small Library
- Multi-purpose room for classes/activities
- Gym/Workout area
- Space for a farmer's market accessible to all
- Pool
- Convenience Store
- Space for mentoring
- Copy room and services
- Dentist
- Places of worship
- Exercise Room
- Autonomous neighborhood
- Opportunities for small business

Community Feedback: Improve Safety





Health & Wellness

- Facilitate access to medical home either via consistent/easy to access transportation or by in-neighborhood, comprehensive clinic.
- Provide mental health services and communitybased trauma-informed care.
- Create a multi-prong approach to food insecurity.
- Provide quality facilities and programming for recreation and physical fitness.
- management of housing and amenities.
- disabilities.





Education & Youth


- Expand early education.
- Expand out-of-school time offerings.
- Provide reliable and free/affordable internet.
- Create better physical and programmatic connections with downtown Library.





Income & Employment

- Provide supports and opportunity for microenterprise via low and no-cost incubator space.
- Leverage local businesses/development to create pathways/pipeline for job and training opportunities.
- Create job center for training and employment assistance as well as financial empowerment programs.
- Provide resources and supports to eliminate barriers to employment and training.






Cross-cutting Initiatives/Priorities

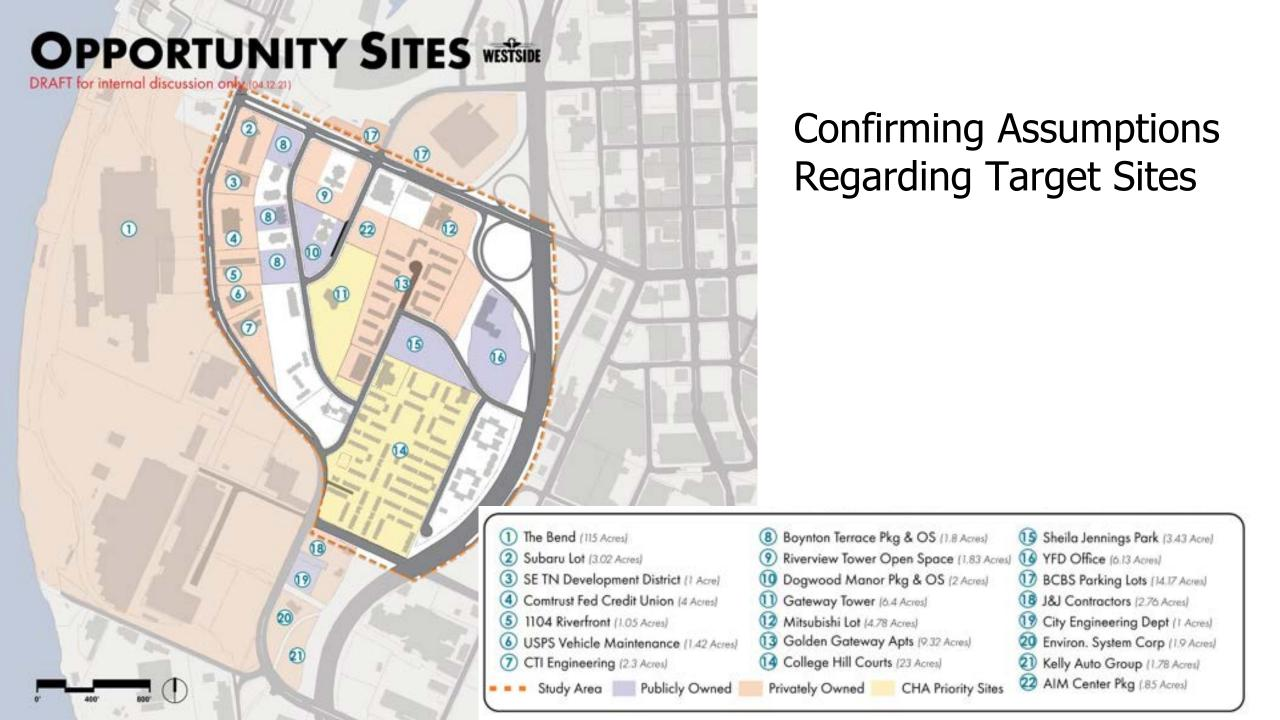
- Support resident initiated and led activities.
- Invest in outreach and engagement to connect residents with existing services.
- Co-locate services and/or create physical and programmatic connections between key services in the neighborhood and beyond.
- Create flexible, multi-use spaces.
- Invest in/expand programs already in the community.
- Prioritize consistency and long-term commitment to programming.
- Create places & programs for socializing with particular attention to seniors & youth.
- Center the Arts.







What if we can create a plan that reflects the community's priorities?





Summary, Next Steps & Wrap Up

Westside
A thriving
Growing
Community
Moving
Culturally sound
Embracing what was
Building a healthy
Enlightened
Rich future for
everyone

~E







Guiding Principles

- People-Centric Plan
- Build Upon Strengths
- Replace Affordable Units 1 for 1
- Mixed Income
- Mixed Use
- Preserve Community Assets & Culture
- Leverage Publicly Controlled Land
- Explore Public/Private Partnerships
- Scalable Plan that Grows as Additional Opportunities Emerge





Thank you!

Visit westsideevolves.com for more information.



